
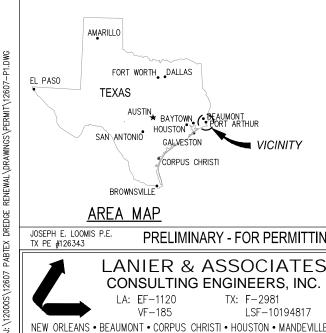
Received: 2 October 2024







JEFFERSON COUNTY LAT. 29' 55' 50" N LONG. 93' 52' 31" W



JOSEPH E. LOOMIS P.E. TX PE #126343

PRELIMINARY - FOR PERMITTING PURPOSES ONLY, NOT FOR CONSTRUCTION

KANSAS CITY SOUTHERN RAILROAD PORT ARTHUR TEXAS

DRAWN. PABTEX DOCK CHECK _ JOB NO_ PROPOSED MAINTENANCE DREDGE SHEET No. VICINITY MAP AND AREA MAP OF

LANIER & ASSOCIATES CONSULTING ENGINEERS, INC.

LA: EF-1120 VF-185

TX: F-2981 LSF-10194817

NEW ORLEANS • BEAUMONT • CORPUS CHRISTI • HOUSTON • MANDEVILLE

APR.'24 DATE. DESIGN ADG HMS 12607

REV

Α



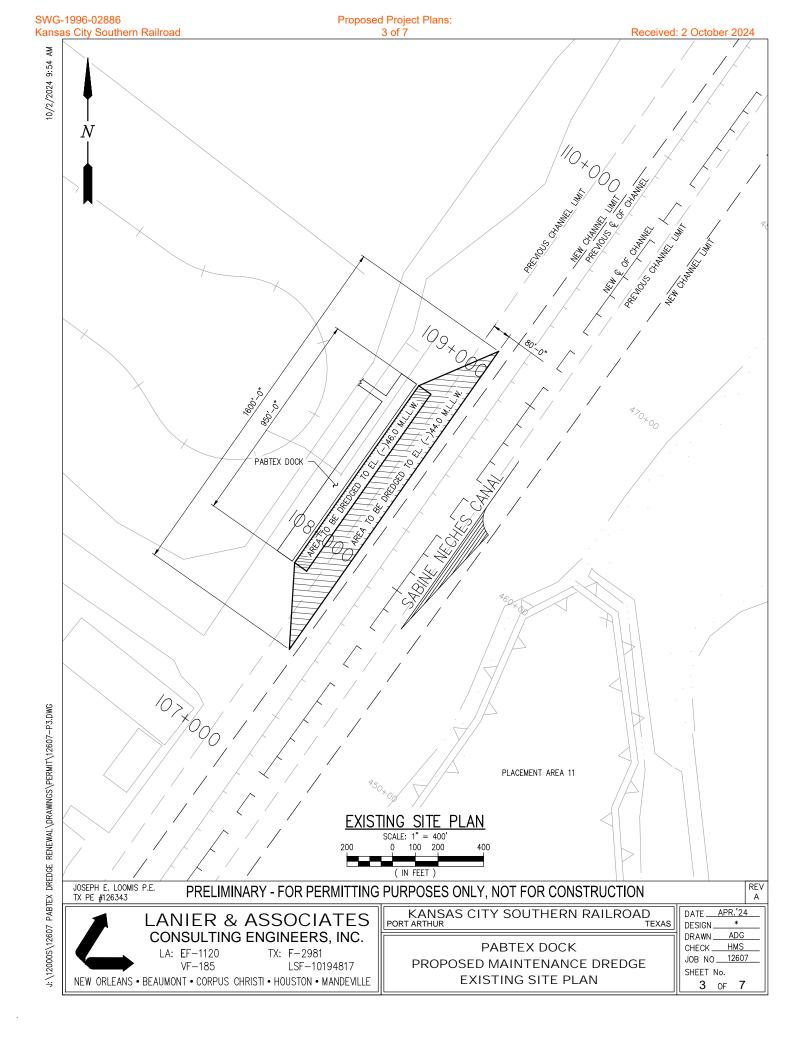
NEW ORLEANS • BEAUMONT • CORPUS CHRISTI • HOUSTON • MANDEVILLE

VF-185

LSF-10194817

PROPOSED MAINTENANCE DREDGE **LOCATION MAP**

DATE_	APR.'24
DESIGN	*
DRAWN.	ADG
CHECK .	HMS
JOB NO	12607
SHEET	No.
2	OF 7




OF

NEW ORLEANS • BEAUMONT • CORPUS CHRISTI • HOUSTON • MANDEVILLE

AM

10/2/2024 9:56





JOSEPH E. LOOMIS P.E.

PRELIMINARY - FOR PERMITTING PURPOSES ONLY, NOT FOR CONSTRUCTION

KANSAS CITY SOUTHERN RAILROAD PORT ARTHUR TEXAS

DATE. APR.'24 DESIGN DRAWN ADG CHECK. JOB NO. 12607 SHEET No. 5 OF

Α

LANIER & ASSOCIATES CONSULTING ENGINEERS, INC.

LA: EF-1120 VF-185

TX: F-2981 LSF-10194817

NEW ORLEANS • BEAUMONT • CORPUS CHRISTI • HOUSTON • MANDEVILLE

PABTEX DOCK PROPOSED MAINTENANCE DREDGE TYPICAL CROSS SECTION

JOSEPH E. LOOMIS P.E. TX PE #126343

LANIER & ASSOCIATES CONSULTING ENGINEERS, INC.

LA: EF-1120 VF-185

TX: F-2981 LSF-10194817 NEW ORLEANS • BEAUMONT • CORPUS CHRISTI • HOUSTON • MANDEVILLE

<u>AREA</u>

OVERALL

(IN MILES)

PRELIMINARY - FOR PERMITTING PURPOSES ONLY, NOT FOR CONSTRUCTION

KANSAS CITY SOUTHERN RAILROAD PORT ARTHUR

PABTEX DOCK PROPOSED MAINTENANCE DREDGE PLACEMENT AREA OVERALL SITE PLAN

DATE	APR.'24	
DESIGN_	*	
DRAWN_	ADG	
CHECK	HMS	
JOB NO_	12607	
SHEET No.		
6 OF 7		

